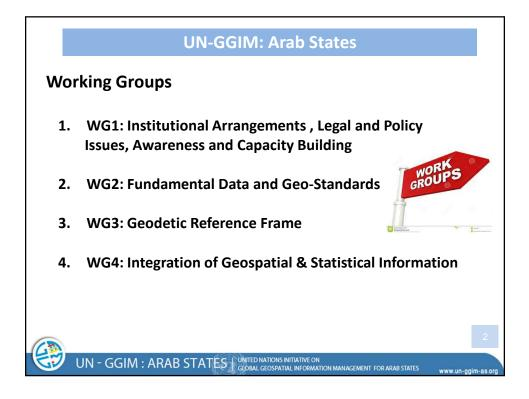

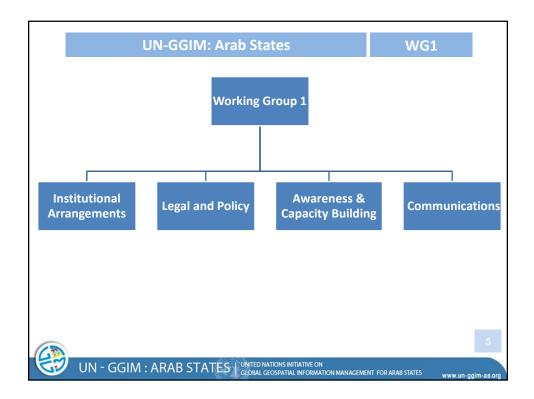
International Workshop on Legal & Policy frameworks for Geospatial Information Management licensing of Geospatial Information






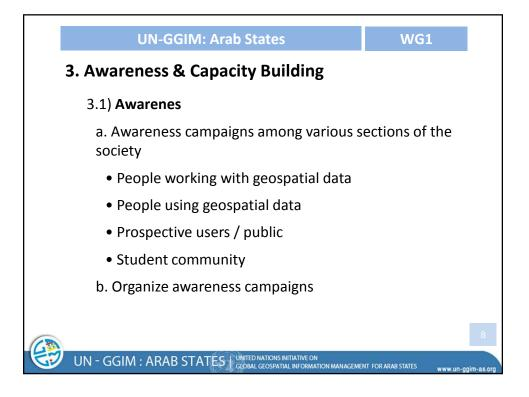


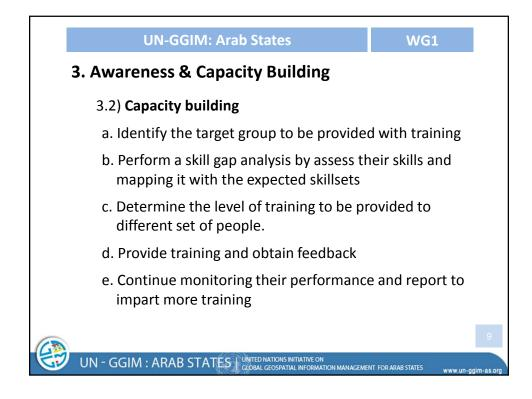















GOAL												
Institutional Arrangements												
BENCHMARKS FOR SUCCESS												
Conduct a survey to investigate and assess the development of the member countries, with focus on access, management, update, web-based services and sharing of data/service												
EVALUATION PLAN												
STRATEGIC ACTION DESCRIPTIONS	PARTY / DEPT RESPONSIBLE	DATE TO BEGIN	DATE DUE	RESOURCES REQUIRED	POTENTIAL HAZARDS	DESIRED OUTCOME						
draft report of current status of NSDI												
final report of current status of NSDI												
Regional Geospatial Data Catalogue: Making data discoverable												
Country reports												
Geospatial Data Access and Delivery: Open access to data												
Regional repository												
ADDITIONAL NOTES												
11												

		GOAL									
Awareness Raising and Capacity Building											
BENCHMARKS FOR SUCCESS											
TRAININNGS, SKILS, AWARENES RAISING											
EVALUATION PLAN											
STRATEGIC ACTION DESCRIPTIONS	PARTY / DEPT RESPONSIBLE	DATE TO BEGIN	DATE DUE	RESOURCES REQUIRED	POTENTIAL HAZARDS	DESIRED OUTCOME					
Training courses on regional SDI, portal/platform and application											
Workshops, seminars co-organized with other International organizations											
Promote Network of academic											
ADDITIONAL NOTES											
12											

