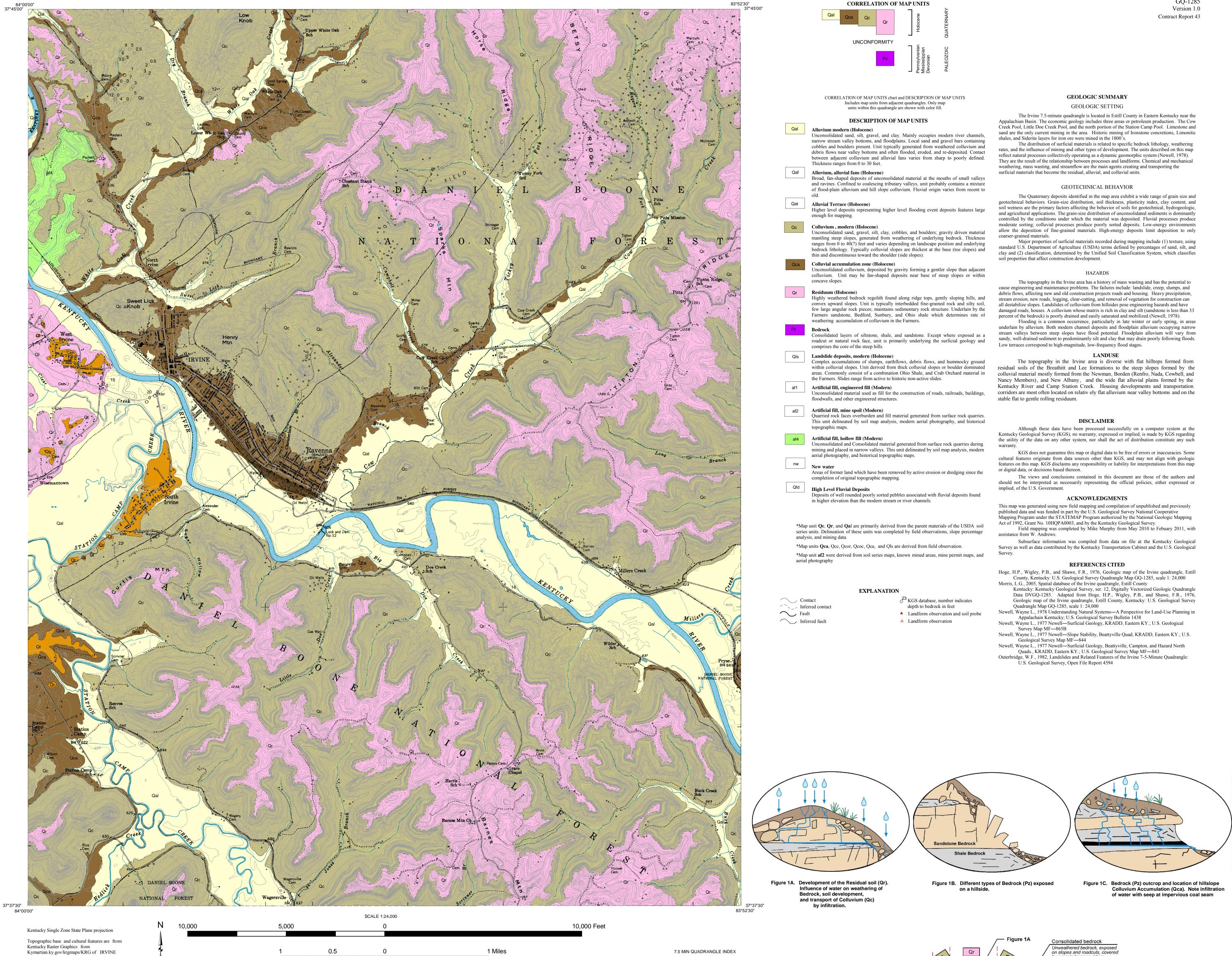
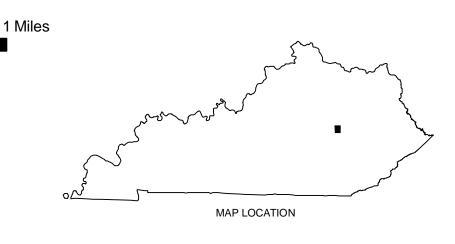
Kentucky Geological Surv



QUATERNARY GEOLOGIC MAP OF THE IRVINE 7.5-MINUTE QUADRANGLE, EASTERN KENTUCKY Mike Murphy ed by Scott Waninger



1 Kilometers

CONTOUR INTERVAL 20 FEET

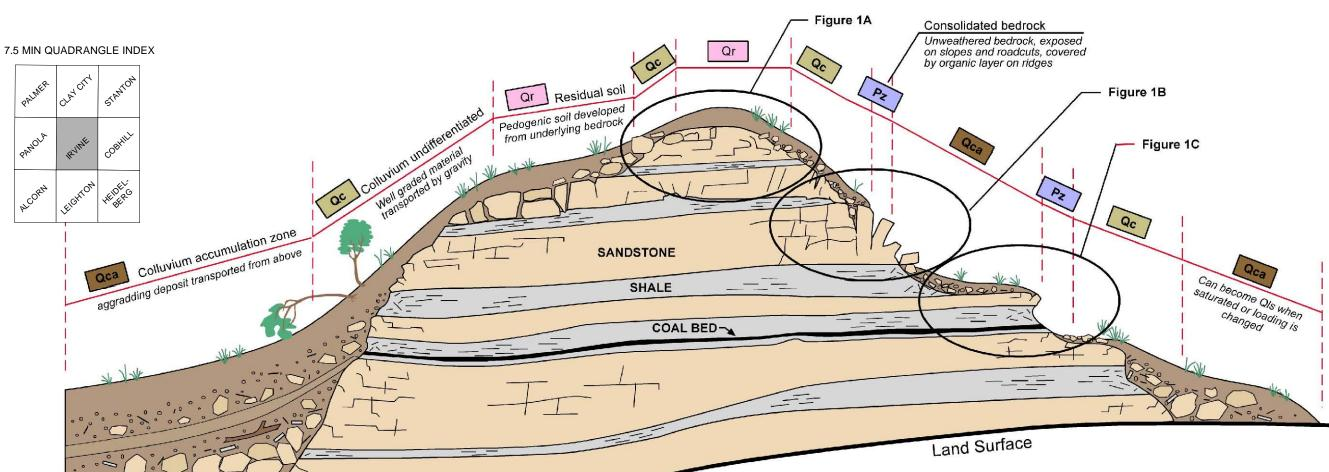


Figure 1. Conceptual model of the geomorphic processes in the Irvine 7.5-minute quadrangle