




UNCCD delineation of drylands

-  dry subhumid: P/PET 0.50 - 0.65
-  semiarid: P/PET 0.20 - 0.50
-  arid: P/PET 0.05 - 0.20



Source: ESRI, 1993; CRU/UEA; UNEP/GRID, 1991
Scale: 1:100 million
Projection: Robinson