HOW HURRICANE SMART ARE YOU?

- 1. Do you know the difference between a Hurricane WATCH and WARNING?
- 2. Can you find and interpret forecasting graphics by the National Hurricane Center (NHC?)
- 3.Do you regularly check the weather THREE times a day?

DON'T get in these SITUATIONS!

DANGER!

A FLOOD WATCH has been issued and you went to go hang out with your friends because you had NO idea this storm was getting closer.

DANGER!

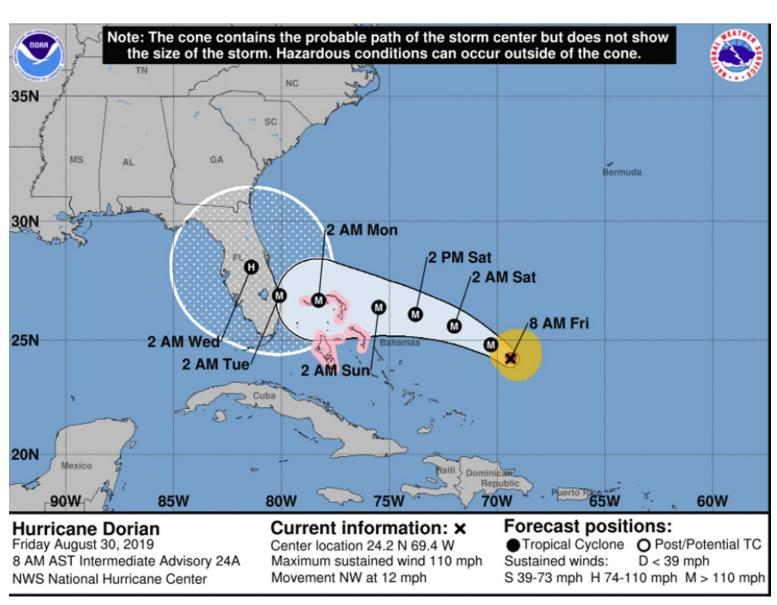
You are uncertain about what the NHC Track Forecast Cone even means.

Potential track area:

Watches:

NOTICE the DANGER!!





KNOW HOW TO FIND AND INTERPRET NHC FORECAST GRAPHICS!

Warnings:

Current wind extent:

There's a RAP for that!

You gotta CHECK THE WEATHER THREE TIMES A DAY.
If it's gonna FLOOD, YOU SHOULDN'T STAY!

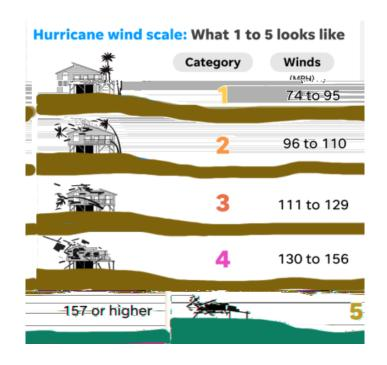
You gotta CHECK the WEATHER AND the NHC.

Tropical Storm Graphics predict what might be.

The CONE may be uncertain,

but YOU shouldn't be. Learn to speak "weather" and be READY

Category 4?
What does THAT mean?
BIG WINDS are coming.
CLEAR THE SCENE!



DO TRACK THESE STORMS!!

HOW PLACE WISE& STORM SURGE SMART are YOU?

4. Can you explain the SCIENCE and ENGINEERING of why some areas are more flood prone than others?

5. Can you name FIVE factors that can INCREASE storm surge hazard risk?

6. Do you ALWAYS avoid walking or driving through a flooded area?

DON'T get in these SITUATIONS!

DANGER!


You don't pay any attention to the phase of the moon or the tide phase on a rainy day and head out on a trip and then drove through a flooded street!

DANGER!

You don't know THE
WORST POSSIBLE
hurricane landfall location
for YOUR CITY!

NOTICE the DANGER!!

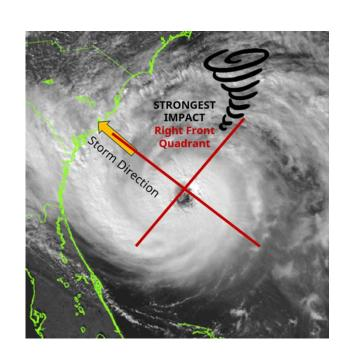








Paved over salt marshes are among THE most flood prone areas!





Will you be in the RIGHT FRONT QUADRANT OF THE STORM? It's THE MOST DANGEROUS!

KNOW FLOOD HAZARD RISK AMPLIFIERS

There's a RAP for that!

You gotta NOTICE the MOON.
You gotta NOTICE the TIDES.
You gotta be prepared if the waters
RISE!

TIDE CHARTS, FORECASTS, LANDMARKS, APPS – Gotta check them out so you don't get TRAPPED!





DO ACT!

HOW PREP READY ARE YOU?

- 7. Have you and your family downloaded (and know how to use) a tide chart app, the FEMA app, and the state emergency management department app?
- 8. Do you and your family always obey hurricane evacuation orders and leave?
- 9. Have you and your family 1)made a WRITTEN family emergency plan, including the phone numbers of emergency contacts; 2) identified your evacuation route; and 3) prepared an EMERGENCY KIT?
- 10. Do you think it's important to learn how to swim?

DON'T get in these SITUATIONS!

DANGER!

You got separated from your family, your cell phone died, and you did not have your written emergency contact numbers with you.

DANGER!

You and your family did not download the FEMA app to receive hazard alerts!

DANGER!
You haven't learned how to

swim!

NOTICE the DANGER!!







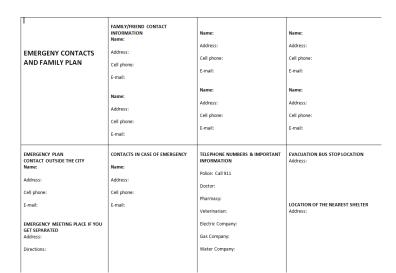






SC Emergency Manager
South Carolina Emergency Management Division
Books & Reference

Add to Wishlist





KNOW WHAT TO DO TO KEEP YOU AND YOUR FAMILY SAFE!

There's a RAP for that!

To avoid a CRISIS, you gotta make a PLAN;
Know what to do and UNDERSTAND.
Use your HEAD.
Know your ROUTE;
And STAY TOGETHER if you have to
GET OUT!

Listen to us KIDS.
We KNOW what to DO.
No time to wait,
and we mean YOU!

Get Water Safe.
Do it for yourself.
Move in the water
'Cause it's good for
your health!



DO this for YOU!